



PURPOSE OF TONIGHT'S MEETING



INTRODUCE PUBLIC PROCESS TO PLAN THE FUTURE OF THE SANTA MONICA AIRPORT LAND

- Process for community engagement, testing and refinement
- Scope of work including Existing Conditions, Outreach and Scenario Planning





PURPOSE OF TONIGHT'S MEETING



GET YOUR INPUT FOR THE UPCOMING REQUEST FOR PROPOSALS

- Things to study
- Ideas for outreach
- Local history and context





The Role of Sustainability






ROLE OF SUSTAINABILITY IN THE PROJECT



PROJECT PRESENTS SUSTAINABLE, GENERATIONAL OPPORTUNITIES FOR SANTA MONICA

- Sustainable land management
- Resource conservation
- Regenerative design
 - Water, Energy, Nature & Wildlife
- Equity and inclusion
- Health and happiness





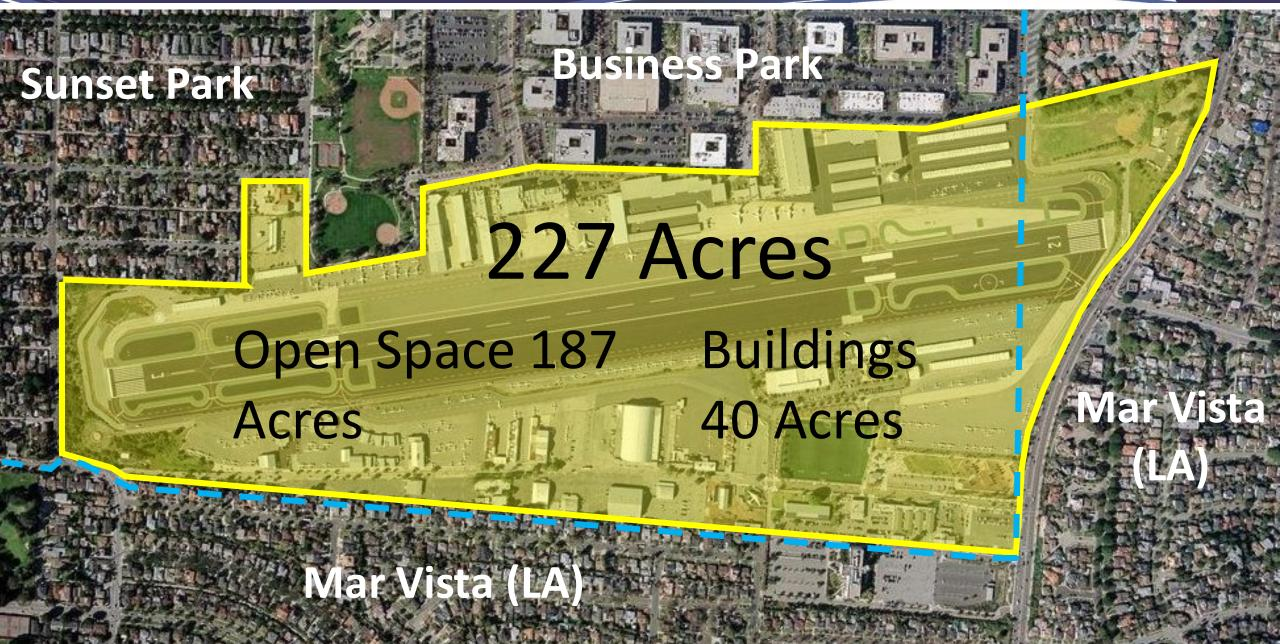
Background





SANTA MONICA AIRPORT TODAY







HISTORY - SANTA MONICA AIRPORT



FROM FARMLAND TO AVIATION AND MANUFACTURING CENTER

- Airfield dedicated 1923 as "Clover Field."
- Santa Monica buys airport land through a park bond in 1926

NATION ACCEPTS AIRPLANE FIELD

Fifty Thousand Persons See

Dedication

Santa Monica Landing-Place Pleases Army Chief

Dozens of Flyers Give Thrill to Spectators

NOTABLES AT BANQUET

The banquet was attended by about 100 reserve officers and was held at the Miramar Hotel. Many officers flew, their own planes from Rockwell Field at San Diego, Crissey Field at San Francisco and Mather Field at Sacramento to attend.

The ceremonies at the field began at 3 p.m. when S. L. Berkeley presented the new field on behalf of the City of Santa Monica. In the group that surrounded him were members of the County Board of Supervisors, of the Santa Mon-

Clover, M., To SE. of city, Alt., 150 ft. Rectangular, 63 A., asobalt surface, Zrunways, 3,000 by 200 ft. entire field available. Pole line, buildings, radio towers N. Beacon, robustnetien, landing area food lights. Beacon, rotating green. Service day and night. Let hand turns permitted in landing and taking of SE,; right hand turns in landing or taking of to E. or N.





SANTA MONICA AIRPORT TODAY



AIRPORT IS HOME TO AVIATION AND NON-AVIATION INDUSTRIES

- 166 total businesses
- 43 industry sectors
- Approx. \$20M annual revenue (Airport Fund)
- Recreational uses
- Arts, culture, education
- Retail and restaurant
- Many more...





SANTA MONICA AIRPORT TODAY



CITY HAS LEGAL AUTHORITY TO **CLOSE AIRPORT**

- Consistent direction from Council to close Airport over past several decades
- Authorized for closure after December 31, 2028
 - Requires Council action
 - Written Notice to FAA
 - Environmental Review
 - Ordinance for closure
- Budget established for planning process to determine future use of land
- History of local measures and community preferences

GENERAL AVIATION

FAA Caves In to City Demand To Close Santa Monica Airport



After the city of Santa Monica shortens SMO airport's runway to 3,500 feet, large business jets like those in the background will no longer be able to use the iconic airport. (Photo: Matt Thurber)









California's Santa Monica Airport (SMO), both historically important and a key part of the National Airspace. System (NAS), will close at the end of 2028, the FAA said on Saturday following two weeks of negotiations between city leaders and the agency. Somewhat sooner, possibly within a year, the city of Santa Monica, which owns the 227-acre airfield, will cut the 4,973-foot runway down to 3,500 feet, effectively eliminating access to the larger jets that currently fly there.

Before Saturday's surprise settlement, the city and FAA had been embroiled in multiple lawsuits, with the city council and its airport commission firmly arguing for closing the airport while the FAA and pro-airport proponents repeatedly pointed out that after World War II, the city had signed an instrument of transfer to keep the airport



MEASURE LOCAL CONTROL (LC)



2014 - MEASURE LC LIMITS LAND USE AT SANTA MONICA AIRPORT

- No new development until voters have approved limits on uses
- Provides exemptions for:
 - Parks and public open spaces
 - Recreational facilities
 - Maintenance/replacement of existing cultural arts and education uses

"Shall the City Charter be amended to:

- (1) Prohibit new development on Airport land, except for parks, public open spaces and public recreational facilities, until the voters approve limits on the uses and development that may occur on the land; and
- (2) Affirm the City Council's authority to manage the Airport and to close all or part of it"

60% yes, 40% no



What We've Heard





COMMUNITY DIRECTION ON AIRPORT



2010-2013 FOCUS ON "NON-AVIATION" LANDS

- Community open space
- Access for pedestrians, cyclists, and transit
- Reduce traffic impacts
- New uses for the benefit of the community (arts, culture, education, housing, light retail, etc.)
- Sustainable agriculture projects
- Incubator for green startup businesses
- Green building practices and sustainability
- Infrastructure improvements
- Improve aesthetics





COMMUNITY DIRECTION ON AIRPORT







AIRPORT CONVERSION REPORT 2020



HIGH-LEVEL OUTLINE OF PROCESS AND SCOPE FOR FUTURE STUDY

- Global case studies
- Implementation pathways
- Funding approaches
- Staffing and consultant recommendations

*The Airport Conversion Report was not published due to delays with the Recreation and Parks Masterplan





The Planning Process





WHAT DOES THE FUTURE HOLD?



ADVANCE PLANNING WORK TO ANTICIPATE 2030 ENVIRONMENT

- Lengthy process to plan and reach consensus for entire 227 acres
- Decommissioning process in parallel with planning

What to Expect Proximate to Closure Period

Now: Los Angeles Community Plan Updates

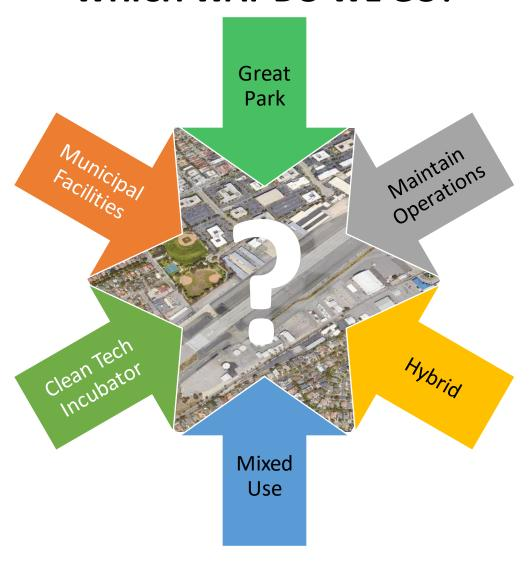
<u>December 2028</u>: Airport Closure Authorized

October 2029: Housing Element 7th Cycle Due

2030ish: General Plan Update (LUCE) Due

<u>Always</u>: Surplus Lands Act

WHICH WAY DO WE GO?







HEIRARCHY OF GOALS TO PROVIDE ACCOUNTABILITY, SUSTAINABILITY AND INCLUSIVITY

21st Century Government

Great Park Goals

Living Community Challenge

- Sustainability
 - Resiliency
- Regenerative
- Multigenerational







ACCOUNTABILITY TO THE COMMUNITY

- Addressing Homelessness
- Clean and Safe Santa Monica
- Cultivate Economic Recovery and Expand Community & Cultural Offerings
- Racial Justice, Equity, & Social Diversity
- Sustainable & Connected Community

Council Priorities for FY 2023-2025







INCLUSIVE AND SELF-SUSTAINING COMMUNITY SPACE



CONNECTED.

Enhance connections and integration to local transit and regional connectors to provide multimodal transportation access to the park.



INCLUSIVE.

Provide programs and opportunities for all. Meet the broad recreational needs of Santa Monica and the regional community. Integrate inclusive play opportunities for all ages, abilities, and types of play.



FLEXIBLE.

Design the park with flexible and multi-use infrastructure to adapt to changing preferences and optimize programming capabilities.



SUSTAINABLE.

Support Santa Monica's sustainability and climate change resiliency priorities by advancing green infrastructure and urban greening initiatives at the park.

Great Park Goals



CELEBRATORY.

Celebrate the history of the site through design and interpretation and involve existing cultural and educational facilities.



INCREMENTAL.

Incrementally build improvements to allow for financial self-sustainability and changes in recreational and use preferences.



SELF-SUSTAINING.

Require the post-closure Airport Park to be a financially self-sustaining facility. Allow for revenue generating opportunities to support the development and ongoing operations and maintenance of the park.



COLLABORATIVE.

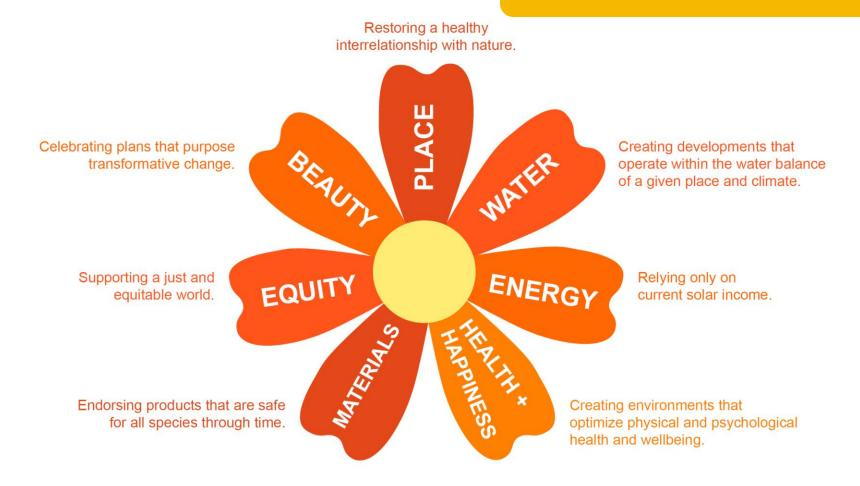
Support public agency partnerships and consider public-private partnerships to develop and maintain the park, as well as to provide community benefits, improvements, and park safety.





TRIPLE BOTTOM LINE SUSTAINABILITY FOR MULTIPLE GENERATIONS

Living Community Challenge





PHASED APPROACH TO PLANNING



THREE FUNDAMENTAL QUESTIONS TO START THE CONVERSATION

What are We Working With?

What Do We Want & Need?

What Can We Afford?

What work needs to be done to prepare the land?

Inclusive, multi-generational vision

Economic Sustainability



PHASED APPROACH TO PLANNING



IDENTIFYING CONSENSUS AROUND COMMUNITY PREFERENCES

Early Visioning

Non-Aviation Lands

Scenario Planning Full Airport

Specific Plan

Implementation

UNDERSTANDING TRADEOFFS

Existing Conditions
Visioning
Economic Feasibility
\$\$\$ Magnitude

GUIDED DEVELOPMENT

Zoning
Master Planning
Governance
Financing
Environmental



SCENARIO PLANNING SCOPE OF WORK



THREE SCOPE COMPONENTS RECOMMENDED

- **1. Establish the baseline.** Comprehensive site evaluation and existing conditions.
- 2. Work with the community.

 Outreach and engagement vision, testing, consensus.
- 3. Scenario planning.
 Concept exploration, alternatives
 planning and refinement around a great
 park and supporting uses.



Park – Non-revenue generating. Costly to build/maintain.



Mixed Use – Revenue generating. Growth concerns.



SCENARIO PLANNING - MODELS



PUBLIC - CITY FINANCED

- Scaled up version of conventional park.
- City leads with public funds.
- Traditionally done in large cities, would be challenging for Santa Monica.





SCENARIO PLANNING - MODELS



PUBLIC + BENEFACTOR

- Requires significant private donations
- More conversion of hardscape to parkland and increased access



SCENARIO PLANNING - MODELS



PUBLIC PRIVATE PARTNERSHIP

- City partnership with neighborhood development interests.
- Increased access including public transportation connection to the Expo line possible.
- Airport Avenue could be realigned to allow multimodal access and improve intersections.

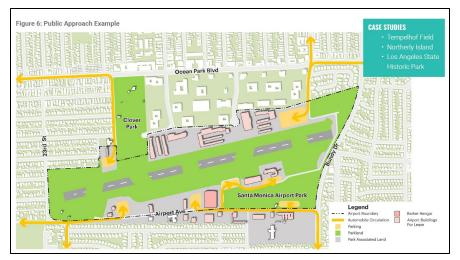




SCENARIO PLANNING - \$\$ MODELS



PUBLIC - CITY FINANCED




PUBLIC + BENEFACTOR



PUBLIC PRIVATE PARNTERSHIP



OTHER?





Outreach & Engagement





OUTREACH AND ENGAGEMENT



JUST, DIVERSE, EQUITABLE & INCLUSIVE

• Multi-year community dialogue requiring a modern approach to outreach.



WORKSHOPS



DEMOCRATIC LOTTERIES



ONLINE SURVEYS



YOUTH & SENIOR EVENTS



SM+LA NEIGHB. GROUPS



BIZ GROUPS



STAKEHOLDER MTGS



REGIONAL PARTNERS



Timelines



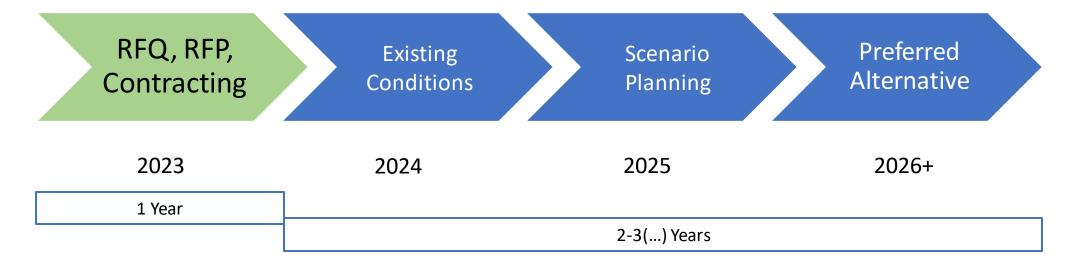


TIMELINE OVERVIEW



Project Completion - 2026 (ish)

Project Process





HOW TO CONTACT US



EMAIL:

thefutureofsmo@santamonica.gov

WEBSITE:

http://www.santamonica.gov/future-of-santa-monica-airport-project

